


Criterion: IV Infrastructure and Learning Resources Year: 2023-2024



### **INFRASTRUCTURE**



neral Security	Details	Quick Heal	Previous Versions
Property GPS		Value	
Latitude		21; 11; 41.429999999999929	
Longitude		81; 17; 50.592000000042	
Altitude		233.5	
File			
Name		057A4674.JPG	
item type		JPG File	
Folder path		F:\Criteria IV\31-01-2022	
Date created		07-02-2022 15:11	





AQAR



#### SWAMI VIVEKANAND BOTANICAL GARDEN







AQAR Criterion: IV Infrastructure and Learning Resources

Year: 2023-2024



### **ADMINISTRATIVE BLOCK**



57WX+F4P, Deepak Nagar, Malviya Nagar, Chhattisgarh 491001, India

Latitude 21.19635742°

Local 11:29:30 AM GMT 05:59:30 AM Longitude 81.29692542°

Altitude 243.16 meters Thursday, 10-02-2022

Note : Govt VYT PG.Auto.College,Durg



**GPS Map Camera** Raipur Naka,G.E. Road ,Durg ,Chhattisgarh ,India, I Govt. V.Y.T. PG.Autonomous College Lat 21.196532° Long 81.296363° 13/04/23 02:05 PM GMT +05:30









#### PRINCIPAL CHAMBER











Criterion: IV Infrastructure and Learning Resources Year: 2023-2024



#### MAIN OFFICE

#### AWAK- JAVAK COUNTER



#### HEAD CLERK

# Best Autonomous Best Autonomous College Lat 21.196532° Long 81.296363° 15/12/22 04:38 PM GMT +05:30

#### REGISTRAR



#### **SCHOLARSHIP UNIT**



#### **ACCOUNT OFFICE**



#### **COMPUTER ROOM**





Criterion: IV Infrastructure and Learning Resources Year: 2023-2024



### **COLLEGE CAMPUS**

### **BARRIER**



### **GUARD ROOM**



GE Rd, Deepak Nagar, Titurdiha, Chhattisgarh 491001, India

Latitude 21.19535803°

Local 06:04:38 PM GMT 12:34:38 PM 81.29717727° Altitude 236.58 meters Tuesday, 22-03-2022

Longitude

Note : Govt VYT PG.Auto.College,Durg








### **2 WHEELER AND 4 WHEELER PARKING ZONE**



### **CAR PARKING**



Latitude 21.19581938°

Local 11:40:58 AM GMT 06:10:58 AM Longitude 81.29702904°

Altitude 230.52 meters Thursday, 10-02-2022

Note : Govt VYT PG.Auto.College,Durg









#### **CYCLE STAND**







AQAR

### **TWO WHEELER PARKING FOR STUDENTS**









### **BLOCK-A**



Local 11:59:29 AM GMT 06:29:29 AM

Altitude 241.51 meters Thursday, 10-02-2022

Note : Govt VYT PG.Auto.College,Durg



Criterion: IV Infrastructure and Learning Resources Year: 2023-2024



### **BLOCK-B**

**FRONT VIEW** 






### **BACK VIEW**







### **BLOCK-C**



#### **NEW MEETING HALL**





Criterion: IV Infrastructure and Learning Resources Year: 2023-2024



### **GOLDEN JUBILEE HALL**









### **STUDY CENTER**

### PT. SUNDER LAL SHARMA OPEN UNIVERSITY



57WX+F4P, Deepak Nagar, Malviya Nagar, Chhattisgarh 491001, India

Latitude 21.19630588° Local 11:43:54 AM GMT 0<u>6:13:54 AM</u> Longitude 81.29748734°

Altitude 248.38 meters Thursday, 10-02-2022

Note : Govt VYT PG.Auto.College,Durg

### **IGNOU STUDY CENTRE**

**CENTRE NO-1503** 



57WX+F4P, Deepak Nagar, Malviya Nagar, Chhattisgarh 491001, India

Latitude 21.19638069°

Local 11:46:26 AM GMT 06:16:26 AM Longitude 81.29768564° Altitude 235.6 meter

Altitude 235.6 meters Thursday, 10-02-2022

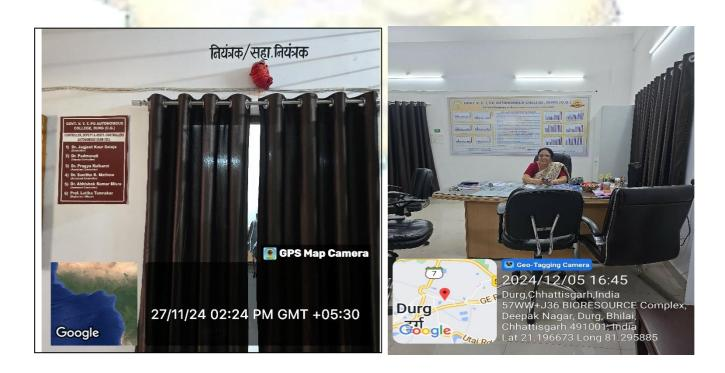
Note : Govt VYT PG.Auto.College,Durg





### **AUTONOMOUS EXAMINATION CELL**









AQAR







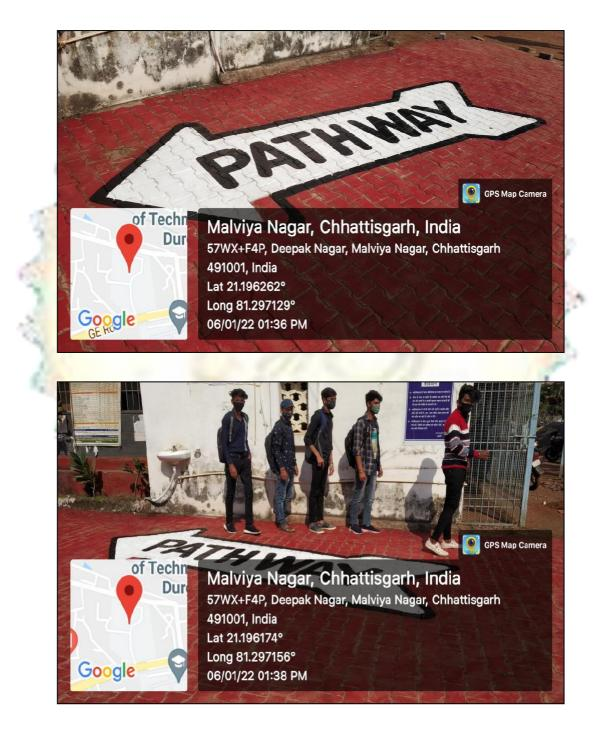








### PATH WAY







### RAMPS AND RAILS



















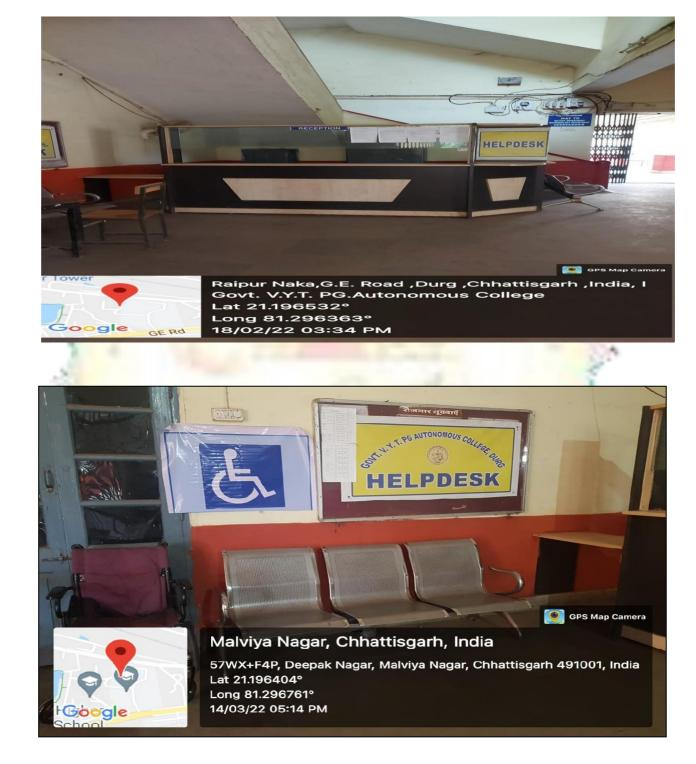








### HELP DESK







### **CONFRENCE ROOM**







Coogle

AQAR

#### Criterion: IV Infrastructure and Learning Resources Year: 2023-2024



### **TAGORE HALL**



Raipur Naka,G.E. Road ,Durg ,Chhattisgarh ,India, I Govt. V.Y.T. PG.Autonomous College Lat 21.196532° Long 81.296363° 29/08/24 12:17 PM GMT +05:30



AQAR



### **SHAHID VEER NARAYAN AUDITORIUM**

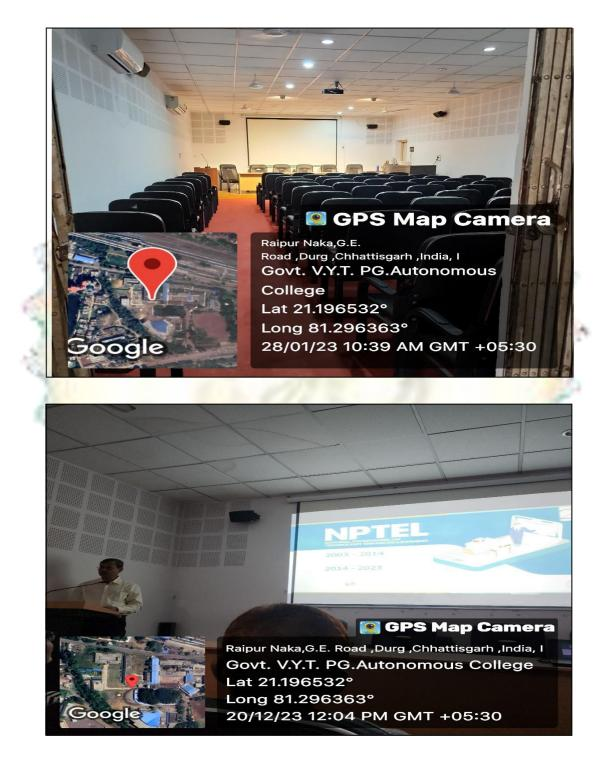




AQAR



### SWAMI VIVEKANANDA AUDIO VISUAL HALL









### **GAJANAN MADHAV MUKTIBODH SABHAGAR**






#### Criterion: IV Infrastructure and Learning Resources Year: 2023-2024



### PLACEMENT CELL







ooale

GPS Map Camera

Raipur Naka,G.E. Road ,Durg ,Chhattisgarh ,India, I Govt. V.Y.T. PG.Autonomous College Lat 21.196532° Long 81.296363° 14/01/23 04:08 PM GMT +05:30



AQAR



## **DEPARTMENTS**



#### **DEPARTMENT OF GEOLOGY**







सा विद्या या विमुक्तये

AQAR

#### **Criterion: IV Infrastructure and Learning Resources** Year: 2023-2024



#### **DEPARTMENT OF POLITICAL SCIENCE**





Criterion: IV Infrastructure and Learning Resources Year: 2023-2024

#### DEPARTMENT OF LIBRARY SCIENCE



#### **DEPARTMENT OF YOGA & PHILOSOPHY**







#### Criterion: IV Infrastructure and Learning Resources Year: 2023-2024



#### DEPARTMENT OF ANTHROPOLOGY



#### **DEPARTMENT OF COMMERCE**

















AQAR




AQAR












#### Criterion: IV Infrastructure and Learning Resources Year: 2023-2024


#### DEPARTMENT OF HINDI AND ECONOMICS














To



11.3

AQAR



AQAR







